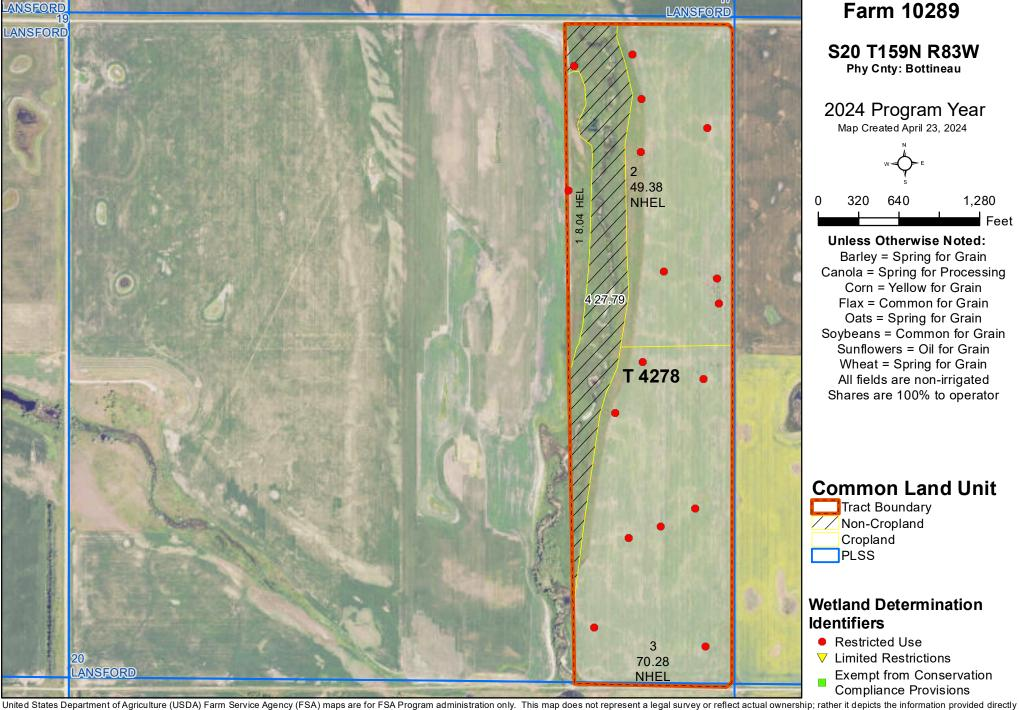
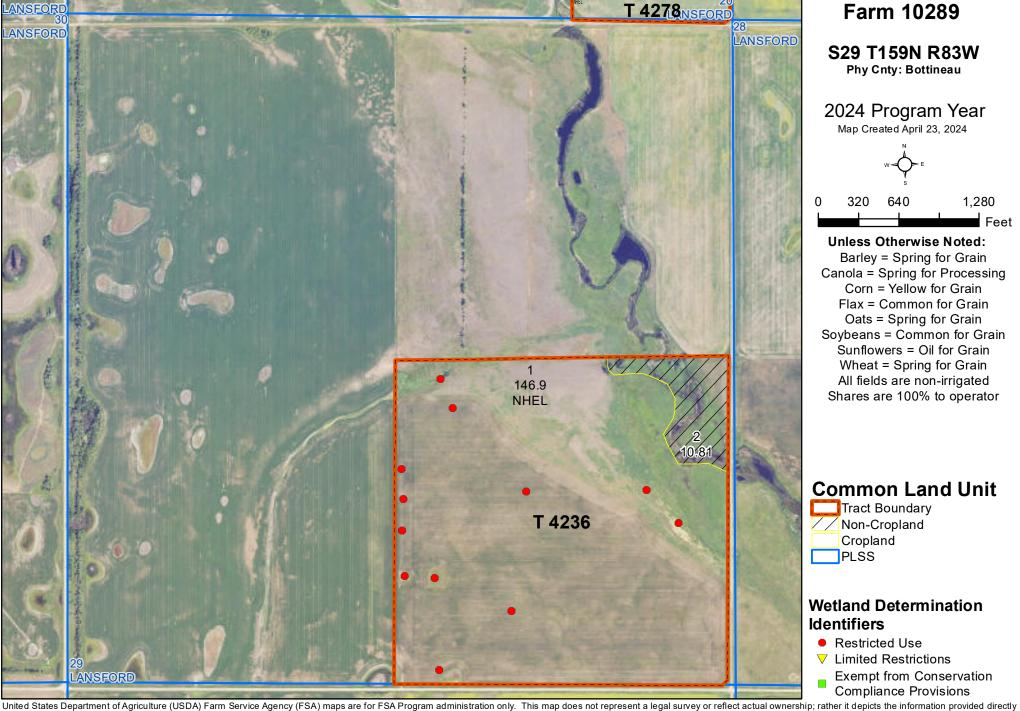


1.250

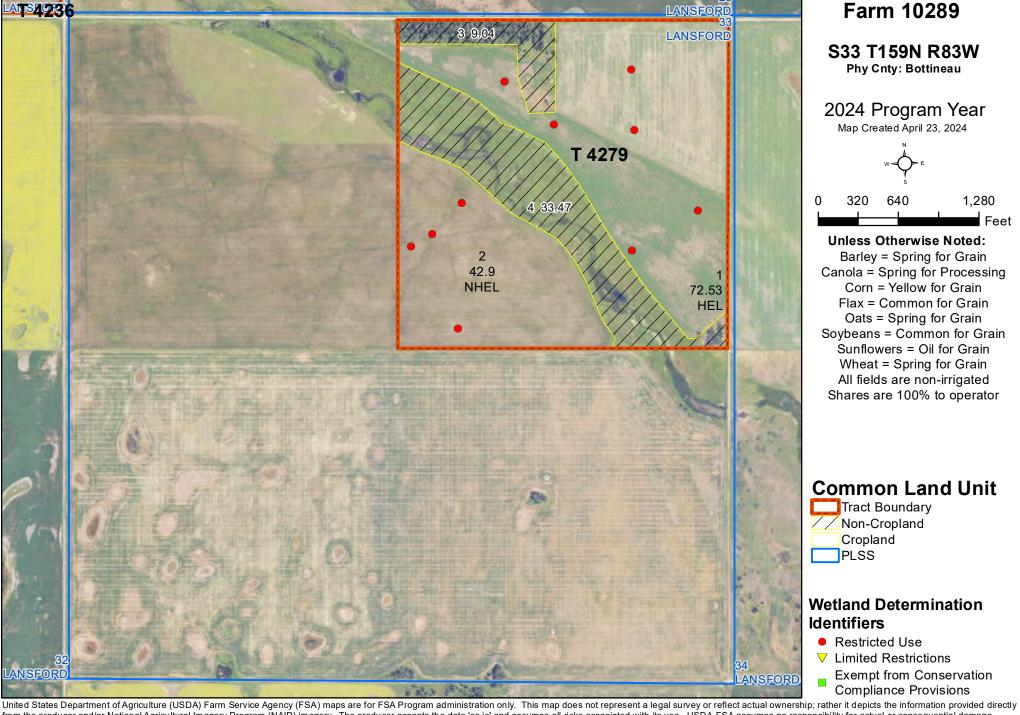
United States Department of Agriculture (USDA) Farm Service Agency (FSA) maps are for FSA Program administration only. This map does not represent a legal survey or reflect actual ownership; rather it depicts the information provided directly from the producer and/or National Agricultural Imagery Program (NAIP) imagery. The producer accepts the data 'as is' and assumes all risks associated with its use. USDA-FSA assumes no responsibility for actual or consequential damage incurred as a result of any user's reliance on this data outside FSA Programs. Wetland identifiers do not represent the size, shape, or specific determination of the area. Refer to your original determination (CPA-026 and attached maps) for exact boundaries and determinations or contact USDA Natural Resources Conservation Service (NRCS). The imagery displayed on this map was collected in calendar year 2023.



United States Department of Agriculture (USDA) Farm Service Agency (FSA) maps are for FSA Program administration only. This map does not represent a legal survey or reflect actual ownership; rather it depicts the information provided directly from the producer and/or National Agricultural Imagery Program (NAIP) imagery. The producer accepts the data 'as is' and assumes all risks associated with its use. USDA-FSA assumes no responsibility for actual or consequential damage incurred as a result of any user's reliance on this data outside FSA Programs. Wetland identifiers do not represent the size, shape, or specific determination of the area. Refer to your original determination (CPA-026 and attached maps) for exact boundaries and determinations or contact USDA Natural Resources Conservation Service (NRCS). The imagery displayed on this map was collected in calendar year 2023.



United States Department of Agriculture (USDA) Farm Service Agency (FSA) maps are for FSA Program administration only. This map does not represent a legal survey or reflect actual ownership; rather it depicts the information provided directly from the producer and/or National Agricultural Imagery Program (NAIP) imagery. The producer accepts the data 'as is' and assumes all risks associated with its use. USDA-FSA assumes no responsibility for actual or consequential damage incurred as a result of any user's reliance on this data outside FSA Programs. Wetland identifiers do not represent the size, shape, or specific determination of the area. Refer to your original determination (CPA-026 and attached maps) for exact boundaries and determinations or contact USDA Natural Resources Conservation Service (NRCS). The imagery displayed on this map was collected in calendar year 2023.



United States Department of Agriculture (USDA) Farm Service Agency (FSA) maps are for FSA Program administration only. This map does not represent a legal survey or reflect actual ownership; rather it depicts the information provided directly from the producer and/or National Agricultural Imagery Program (NAIP) imagery. The producer accepts the data 'as is' and assumes all risks associated with its use. USDA-FSA assumes no responsibility for actual or consequential damage incurred as a result of any user's reliance on this data outside FSA Programs. Wetland identifiers do not represent the size, shape, or specific determination of the area. Refer to your original determination (CPA-026 and attached maps) for exact boundaries and determinations or contact USDA Natural Resources Conservation Service (NRCS). The imagery displayed on this map was collected in calendar year 2023.

**United States Department of Agriculture** Farm Service Agency

**Abbreviated 156 Farm Record** 

**FARM: 10289** 

Prepared: 12/31/24 8:19 AM CST

Crop Year: 2025

Form: FSA-156EZ

See Page 4 for non-discriminatory Statements.

**Operator Name** 

**CRP Contract Number(s)** : None

: 38-009-2024-33 Recon ID

**Transferred From** : None ARCPLC G/I/F Eligibility : Eligible

	Farm Land Data								
Farmland	Cropland	DCP Cropland	WBP	EWP	WRP	GRP	Sugarcane	Farm Status	Number Of Tracts
623.06	541.95	541.95	0.00	0.00	0.00	0.00	0.0	Active	4
State Conservation	Other Conservation	Effective DCP Cropland		Double	Cropped	CRP	MPL	DCP Ag.Rel. Activity	SOD
0.00	0.00	541.9	5 0.0		00	0.00	0.00	0.00	0.00

Crop Election Choice						
ARC Individual	ARC County	Price Loss Coverage				
None	None	WHEAT, OATS, SNFLR, BARLY, CANOL, CRAMB				

DCP Crop Data							
Crop Name	Base Acres	CCC-505 CRP Reduction Acres	PLC Yield	HIP			
Wheat	334.92	0.00	36				
Oats	1.80	0.00	44				
Sunflowers	0.60	0.00	1395				
Barley	86.41	0.00	63				
Canola	91.00	0.00	1477				
Crambe	3.30	0.00	1377				

**TOTAL** 518.03 0.00

### **NOTES**

: 3022 **Tract Number** 

Description : NE 33 161 82

**FSA Physical Location** : NORTH DAKOTA/BOTTINEAU : NORTH DAKOTA/BOTTINEAU **ANSI Physical Location** 

**BIA Unit Range Number** 

**HEL Status** : HEL field on tract. Conservation system being actively applied

: Tract contains a wetland or farmed wetland **Wetland Status** 

**WL Violations** : None

Owners

Other Producers : None Recon ID : None

Form: FSA-156EZ

United States Department of Agriculture Farm Service Agency

**Abbreviated 156 Farm Record** 

**FARM**: 10289

Prepared: 12/31/24 8:19 AM CST

Crop Year: 2025

### **Tract Land Data**

Tract 3022 Continued ...

Farm Land	Cropland	DCP Cropland	WBP	EWP	WRP	GRP	Sugarcane
151.92	151.92	151.92	0.00	0.00	0.00	0.00	0.0
State Conservation	Other Conservation	Effective DCP Cropland	Double Cropped	CRP	MPL	DCP Ag. Rel Activity	SOD
0.00	0.00	151.92	0.00	0.00	0.00	0.00	0.00

DCP Crop Data							
Crop Name	Base Acres	PLC Yield					
Wheat	80.40	0.00	34				
Oats	1.80	0.00	44				
Sunflowers	0.60	0.00	1395				
Barley	12.80	0.00	67				
Canola	29.10	0.00	1470				
Crambe	3.30	0.00	1377				

TOTAL 128.00 0.00

### **NOTES**

Tract Number : 4236

Description : SE 29 159 83

FSA Physical Location : NORTH DAKOTA/BOTTINEAU

ANSI Physical Location : NORTH DAKOTA/BOTTINEAU

BIA Unit Range Number :

HEL Status : NHEL: No agricultural commodity planted on undetermined fields

Wetland Status : Tract contains a wetland or farmed wetland

WL Violations : None

**Owners** 

**Other Producers** 

Recon ID : None

Tract Land Data							
Farm Land	Cropland	DCP Cropland	WBP	EWP	WRP	GRP	Sugarcane
157.71	146.90	146.90	0.00	0.00	0.00	0.00	0.0
State Conservation	Other Conservation	Effective DCP Cropland	Double Cropped	CRP	MPL	DCP Ag. Rel Activity	SOD
0.00	0.00	146.90	0.00	0.00	0.00	0.00	0.00

Form: FSA-156EZ

USDA United States Department of Agriculture Farm Service Agency

**Abbreviated 156 Farm Record** 

**FARM**: 10289

Prepared: 12/31/24 8:19 AM CST

Crop Year: 2025

## **DCP Crop Data**

### Tract 4236 Continued ...

Crop Name	Base Acres	CCC-505 CRP Reduction Acres	PLC Yield
Wheat	80.80	0.00	36
Barley	49.40	0.00	62
Canola	16.70	0.00	1480

TOTAL 146.90 0.00

### **NOTES**

Tract Number : 4278

**Description** : E2E2 20 159 83

FSA Physical Location : NORTH DAKOTA/BOTTINEAU

ANSI Physical Location : NORTH DAKOTA/BOTTINEAU

BIA Unit Range Number

HEL Status : HEL field on tract. Conservation system being actively applied

Wetland Status : Tract contains a wetland or farmed wetland

WL Violations : None

Owners

Other Producers : None Recon ID : None

Tract Land Data							
Farm Land	Cropland	DCP Cropland	WBP	EWP	WRP	GRP	Sugarcane
155.49	127.70	127.70	0.00	0.00	0.00	0.00	0.0
State Conservation	Other Conservation	Effective DCP Cropland	Double Cropped	CRP	MPL	DCP Ag. Rel Activity	SOD
0.00	0.00	127.70	0.00	0.00	0.00	0.00	0.00

DCP Crop Data							
Crop Name	Base Acres	s CCC-505 CRP Reduction Acres					
Wheat	93.30	0.00	36				
Barley	13.00	0.00	62				
Canola	21.40	0.00	1480				

TOTAL 127.70 0.00

## **NOTES**

Form: FSA-156EZ

USDA United States Department of Agriculture Farm Service Agency

**Abbreviated 156 Farm Record** 

**FARM**: 10289

Prepared: 12/31/24 8:19 AM CST

Crop Year: 2025

Tract Number : 4279

**Description**: NE 33 159 83

FSA Physical Location : NORTH DAKOTA/BOTTINEAU
ANSI Physical Location : NORTH DAKOTA/BOTTINEAU

BIA Unit Range Number

HEL Status : HEL field on tract. Conservation system being actively applied

Wetland Status : Tract contains a wetland or farmed wetland

WL Violations : None

**Owners** 

Other Producers : None Recon ID : None

Tract Land Data							
Farm Land	Cropland	DCP Cropland	WBP	EWP	WRP	GRP	Sugarcane
157.94	115.43	115.43	0.00	0.00	0.00	0.00	0.0
State Conservation	Other Conservation	Effective DCP Cropland	Double Cropped	CRP	MPL	DCP Ag. Rel Activity	SOD
0.00	0.00	115.43	0.00	0.00	0.00	0.00	0.00

DCP Crop Data							
Crop Name	Base Acres	PLC Yield					
Wheat	80.42	0.00	36				
Barley	11.21	0.00	62				
Canola	23.80	0.00	1480				

TOTAL 115.43 0.00

## NOTES

In accordance with Federal civil rights law and U.S. Department of Agriculture (USDA) civil rights regulations and policies, the USDA, its Agencies, offices, and employees, and institutions participating in or administering USDA programs are prohibited from discriminating based on race, color, national origin, religion, sex, gender identity (including gender expression), sexual orientation, disability, age, marital status, family/parental status, income derived from a public assistance program, political beliefs, or reprisal or retaliation for prior civil rights activity, in any program or activity conducted or funded by USDA (not all bases apply to all programs). Remedies and complaint filing deadlines vary by program or incident.

Persons with disabilities who require alternative means of communication for program information (e.g., Braille, large print, audiotape, American Sign Language, etc.) should contact the responsible Agency or USDA's TARGET Center at (202) 720-2600 (voice and TTY) or contact USDA through the Federal Relay Service at (800) 877-8339. Additionally, program information may be made available in languages other than English.

To file a program discrimination complaint, complete the USDA Program Discrimination Complaint Form, AD-3027, found online at <a href="http://www.ascr.usda.gov/complaint-filing\_cust.html">http://www.ascr.usda.gov/complaint-filing\_cust.html</a> and at any USDA office or write a letter addressed to USDA and provide in the letter all of the information requested in the form. To request a copy of the complaint form, call (866) 632-9992. Submit your completed form or letter to USDA by: (1) mail: U.S. Department of Agriculture Office of the Assistant Secretary for Civil Rights 1400 Independence Avenue, SW Washington, D.C. 20250-9410; (2) fax: (202) 690-7442; or (3) e-mail: <a href="mailto:program.intake@usda.gov">program.intake@usda.gov</a>, USDA is an equal opportunity provider, employer, and lender.