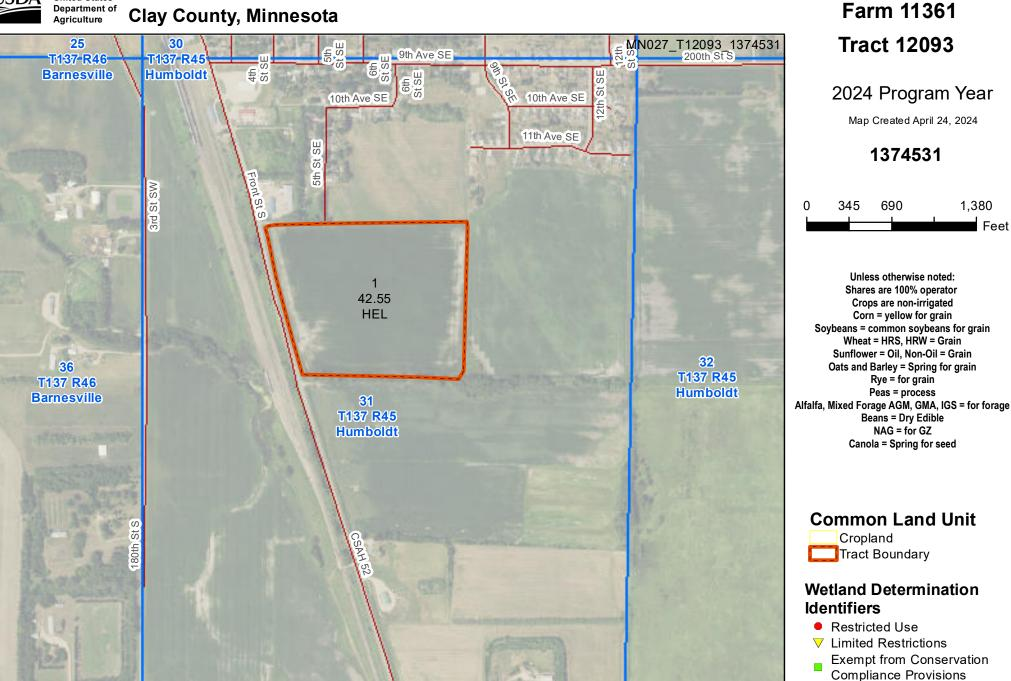
Clay County, Minnesota

100th St



United States Department of Agriculture (USDA) Farm Service Agency (FSA) maps are for FSA Program administration only. This map does not represent a legal survey or reflect actual ownership; rather it depicts the information provided directly from the producer and/or National Agricultural Imagery Program (NAIP) imagery. The producer accepts the data 'as is' and assumes all risks associated with its use. USDA-FSA assumes no responsibility for actual or consequential damage incurred as a result of any user's reliance on this data outside FSA Programs. Wetland identifiers do not represent the size, shape, or specific determination of the area. Refer to your original determination (CPA-026 and attached maps) for exact boundaries and determinations or contact USDA Natural Resources Conservation Service (NRCS). This map displays the 2021 NAIP imagery.

T-3

T136-R45-

Prairie View

Tract Cropland Total: 42.55 acres


Clay County, Minnesota

Farm 11361 **Tract 3151**

2024 Program Year

Map Created April 24, 2024

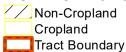
1374531



Unless otherwise noted: Shares are 100% operator Crops are non-irrigated Corn = yellow for grain Soybeans = common soybeans for grain Wheat = HRS, HRW = Grain Sunflower = Oil, Non-Oil = Grain Oats and Barley = Spring for grain Rye = for grain Peas = process Alfalfa, Mixed Forage AGM, GMA, IGS = for forage Beans = Dry Edible NAG = for GZ

Common Land Unit

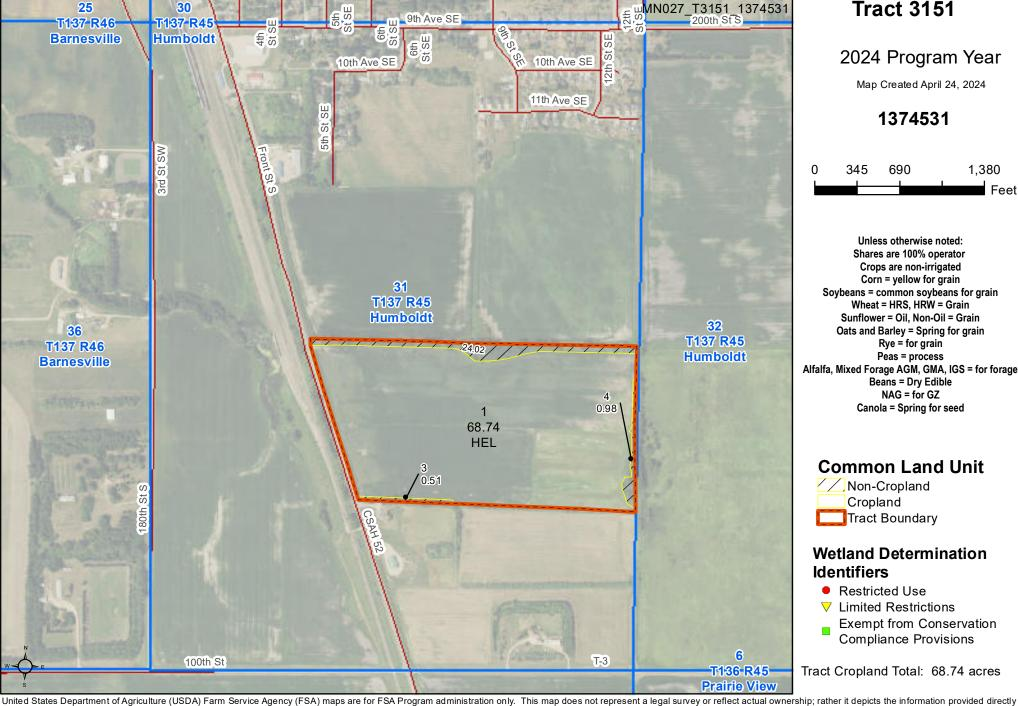
Canola = Spring for seed



Wetland Determination Identifiers

- Restricted Use
- V Limited Restrictions
- **Exempt from Conservation** Compliance Provisions

Tract Cropland Total: 68.74 acres



from the producer and/or National Agricultural Imagery Program (NAIP) imagery. The producer accepts the data 'as is' and assumes all risks associated with its use. USDA-FSA assumes no responsibility for actual or consequential damage incurred as a result of any user's reliance on this data outside FSA Programs. Wetland identifiers do not represent the size, shape, or specific determination of the area. Refer to your original determination (CPA-026 and attached maps) for exact boundaries and determinations or contact USDA Natural Resources Conservation Service (NRCS). This map displays the 2021 NAIP imagery.

MINNESOTA CLAY

Form: FSA-156EZ

United States Department of Agriculture Farm Service Agency

Abbreviated 156 Farm Record

FARM: 11361

Prepared: 10/2/24 12:42 PM CST

Crop Year: 2025

Tract Number : 12093

 Description
 : SENW 31 HUMBOLT

 FSA Physical Location
 : MINNESOTA/CLAY

 ANSI Physical Location
 : MINNESOTA/CLAY

BIA Unit Range Number :

HEL Status : HEL field on tract. Conservation system being actively applied

Wetland Status : Tract does not contain a wetland

WL Violations : None

Owners : SANDRA M PEPPEL, RUTH E BERNIER, MOLLY ANN BYRNE

Other Producers :

Recon ID : None

Tract	Land	Data	
			_

· · · · · · · · · · · · · · · · · · ·							
Farm Land	Cropland	DCP Cropland	WBP	EWP	WRP	GRP	Sugarcane
42.55	42.55	42.55	0.00	0.00	0.00	0.00	0.0
State Conservation	Other Conservation	Effective DCP Cropland	Double Cropped	CRP	MPL	DCP Ag. Rel Activity	SOD
0.00	0.00	42.55	0.00	0.00	0.00	0.00	0.00

DCP Crop Data						
Crop Name	Base Acres	CCC-505 CRP Reduction Acres	PLC Yield			
Corn	22.99	0.00	134			
Sunflowers	2.23	0.00	1276			
Soybeans	16.86	0.00	32			

TOTAL 42.08 0.00

NOTES

MINNESOTA CLAY

Form: FSA-156EZ

United States Department of Agriculture Farm Service Agency

Abbreviated 156 Farm Record

FARM: 11361

Prepared: 10/2/24 12:42 PM CST

Crop Year: 2025

Operator Name

CRP Contract Number(s)

Recon ID

Transferred From

ARCPLC G/I/F Eligibility

Tract Number 3151

See Page 5 for non-discriminatory Statements

Description NSE 31 Humbolt
FSA Physical Location MINNESOTA/CLAY
ANSI Physical Location MINNESOTA/CLAY

BIA Unit Range Number

HEL Status HEL field on tract. Conservation system being actively applied

Wetland Status Tract does not contain a wetland

WL Violations None

Owners SANDRA M PEPPEL, RUTH E BERNIER, MOLLY ANN BYRNE

Other Producers None Recon ID None

Tract Land Data

Farm Land	Cropland	DCP Cropland	WBP	EWP	WRP	GRP	Sugarcane
74.25	68.74	68.74	0.00	0.00	0.00	0.00	0.0

Tract 3151 Continued ...

State Conservation	Other Conservation	Effective DCP Cropland	Double Cropped	CRP	MPL	DCP Ag. Rel Activity	SOD
0.00	0.00	68.74	0.00	0.00	0.00	0.00	0.00

DCP Crop Data						
Crop Name	Base Acres	CCC-505 CRP Reduction Acres	PLC Yield			
Corn	37.15	0.00	134			
Sunflowers	3.60	0.00	1276			
Soybeans	27.24	0.00	32			

TOTAL 67.99 0.00

NOTES