

# Common Land Unit

Tract Boundary
PLSS

Non-Cropland
Cropland

### Wetland Determination Identifiers

Restricted Use

Limited Restrictions

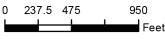
Exempt from Conservation Compliance Provisions

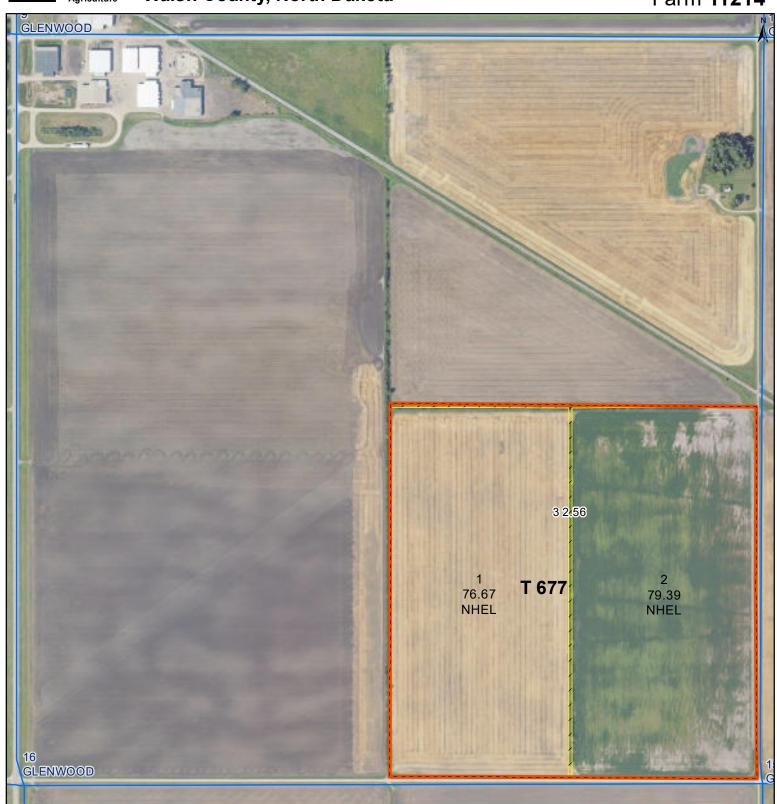
## **Unless Otherwise Noted:**

All crops are for grain All crops are non-irrigated Shares are 100% to Operator 2024 Program Year
Map Created March 26, 2024

S2 T158N R54W

Phy Cnty: Walsh





Tract Boundary Common Land Unit PLSS Non-Cropland Cropland

### Wetland Determination Identifiers

Restricted Use

Limited Restrictions

Exempt from Conservation Compliance Provisions

#### **Unless Otherwise Noted:**


All crops are for grain All crops are non-irrigated Shares are 100% to Operator

# 2024 Program Year

Map Created March 26, 2024

# S16 T158N R54W

Phy Cnty: Walsh



United States Department of Agriculture (USDA) Farm Service Agency (FSA) maps are for FSA Program administration only. This map does not represent a legal survey or reflect actual ownership; rather it depicts the information provided directly from the producer and/or National Agricultural Imagery Program (NAIP) imagery. The producer accepts the data 'as is' and assumes all risks associated with its use. USDA-FSA assumes no responsibility for actual or consequential damage incurred as a result of any user's reliance on this data outside FSA Programs. Wetland identifiers do not represent the size, shape, or specific determination of the area. Refer to your original determination (CPA-026 and attached maps) for exact boundaries and determinations or contact USDA Natural Resources Conservation Service (NRCS). The imagery displayed on this map was collected in calendar year 2023.

**NORTH DAKOTA** 

**WALSH** 

----

Form: FSA-156EZ

See Page 10 for non-discriminatory Statements.



**Abbreviated 156 Farm Record** 

FARM: 11214

Prepared: 7/12/24 4:46 PM CST

Crop Year: 2024

Tract Number : 676

**Description**: W2, N2NE 2-158-54

FSA Physical Location : NORTH DAKOTA/WALSH
ANSI Physical Location : NORTH DAKOTA/WALSH

BIA Unit Range Number :

HEL Status : NHEL: No agricultural commodity planted on undetermined fields

Wetland Status : Tract does not contain a wetland

WL Violations : None

Owners : NEILSON FARM LLP

Other Producers :

Recon ID : None

Tract Land Data							
Farm Land	Cropland	DCP Cropland	WBP	EWP	WRP	GRP	Sugarcane
368.14	357.22	357.22	0.00	0.00	0.00	0.00	0.0

**NORTH DAKOTA** 

Form: FSA-156EZ

**WALSH** 

**United States Department of Agriculture** Farm Service Agency

**Abbreviated 156 Farm Record** 

**FARM: 11214** 

Prepared: 7/12/24 4:46 PM CST

Crop Year: 2024

### Tract 676 Continued ...

State Conservation	Other Conservation	Effective DCP Cropland	Double Cropped	CRP	MPL	DCP Ag. Rel Activity	SOD
0.00	0.00	357.22	0.00	0.00	0.00	0.00	0.00

DCP Crop Data						
Crop Name	Base Acres	CCC-505 CRP Reduction Acres	PLC Yield			
Wheat	135.33	0.00	66			
Corn	8.98	0.00	140			
Soybeans	63.41	0.00	38			

**TOTAL** 207.72 0.00

#### **NOTES**

**Tract Number** : 677

Description : SE 16-158-54

: NORTH DAKOTA/WALSH **FSA Physical Location ANSI Physical Location** : NORTH DAKOTA/WALSH

**BIA Unit Range Number** 

: NHEL: No agricultural commodity planted on undetermined fields **HEL Status** 

**Wetland Status** : Tract does not contain a wetland

**WL Violations** : None

: NEILSON FARM LLP Owners

**Other Producers** 

Recon ID : None

Tract		D-1-
I ract	ı and	I Jata
HUUL	Land	Dutu

Farm Land	Cropland	DCP Cropland	WBP	EWP	WRP	GRP	Sugarcane
158.62	156.06	156.06	0.00	0.00	0.00	0.00	0.0
State Conservation	Other Conservation	Effective DCP Cropland	Double Cropped	CRP	MPL	DCP Ag. Rel Activity	SOD
0.00	0.00	156.06	0.00	0.00	0.00	0.00	0.00

DCP Crop Data						
Crop Name Base Acres CCC-505 CRP Reduction Acres PLC Yie						
Wheat	59.14	0.00	66			
Corn	3.92	0.00	140			
Soybeans	27.71	0.00	38			

**TOTAL** 90.77 0.00

### **NOTES**